### **Digimap for Schools**


ATHOME ...

Writing our History!

## What's it about?

Let's try and find out more about a place's history. What has changed? What is still the same?

Talk to a parent, grandparent, other relative or friend to see what you can find out! You can do this for your own town or a different place.



#### Make a plan!

- WHO...are you going to talk to...a grandparent, aunt or uncle, a family friend? Ask a parent to organise a video or phone call.
- WHERE...what's the place? Where did they grow up?
- WHAT... are your questions? Think about what you can ask... We've given you some ideas below.
- WRITE...it down. You can add the interesting things you find out to a map of your place in Digimap for Schools!

## What...?

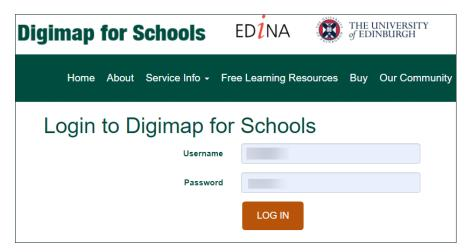
Here are some ideas for questions you could ask. Remember to check your list with a parent before your video or phone call.

- Where did you grow up?
- What was your home like?
- Is your childhood home still there?
- Where was your school?
- What did you like about school?
- What are your memories of school?
- Who was your best friend? Did they live nearby? What did you do or play together?
- Did you have a job? If yes, what was it? Do people still do that job today?
- Where did you shop for food? Small shops or a supermarket?
- Did you know where the food came from? What can you buy now that you couldn't buy when you were a child?
- When did you leave home? Where did you go then?
- What was your job? Do people still do that kind of job now?
- What's the first memory you have?
- What did you do for fun? Was there a cinema or places for dancing or sports?
- What places do you remember that are not there now?

## Write...it down

#### First, find a map of your place.

- 1. Login to Digimap for Schools.
  - Go to: https://digimapforschools.edina.ac.uk/
  - Select the Login button
  - Put in your username\*
  - Put in your password\*
  - Select Log In
  - \*Ask a teacher if you don't know this




- 2. Go to your place. You can type the place name or postcode in the Search box.
- 3. Zoom in or out until you can see enough detail.



- 4. Now open the Map Selector.
- 5. Try the different maps...just select the button to the right of any map name to open it.

6. What map works best? A historic map, or a current one? A 1950s map is ideal for the person I interviewed – they grew up in the 1940s. But your person may be much younger and so you might want an Ordnance Survey map or Aerial map.



#### Now write down some answers

With the Drawing Tools, you can add text, emojis and shapes to a map. Try and record some of the answers you got.

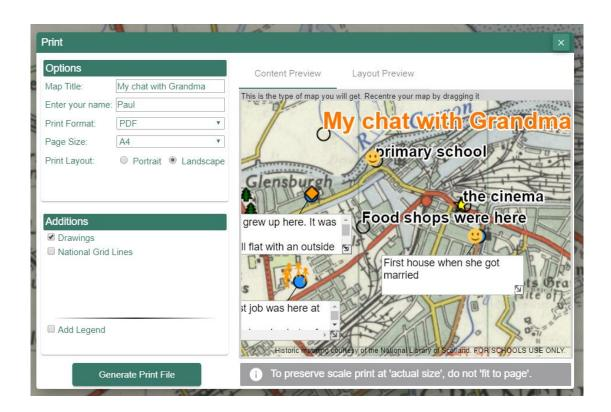
- 1. Select Drawing Tools look on the left.
- 2. Add a text label: maybe something like 'Grandma's town' or 'Talking to Aunty Louise'.
- 3. Can you find where they lived (if it's still there) and add a marker? Just choose your marker then select the house or street.
- 4. Try and add markers or emojis for important places like their school, places they had fun or worked.
- 5. Add labels or text boxes with any of the interesting things they told you.
- 6. Keep adding emojis, text and labels until you are happy with your map 😂

# Share your work

1. Select Print – look above the map



- 2. Type in a title, your name.
- 3. Select Generate Print file.
- 4. Your computer will ask you where to save your PDF file.
- 5. You now have a map you can share with your family, teacher, friends or US! We would love to see it. Tweet us @digimap4schools.



#### Copyright

©EDINA at the University of Edinburgh 2020

This work is licensed under a Creative Commons Attribution Non-Commercial Licence



#### **Images**

Image by Anastasia Gepp from Pixabay

https://pixabay.com/photos/girl-young-board-phone-mobile-3718512/

#### Acknowledgements

- © CollinsBartholomew Ltd (2019) FOR SCHOOLS USE ONLY
- © Crown copyright and database rights 2020 Ordnance Survey (100025252). FOR SCHOOLS USE ONLY.

Aerial photography © Getmapping plc. Contains OS data. FOR SCHOOLS USE ONLY.

Historic mapping courtesy of the National Library of Scotland. FOR SCHOOLS USE ONLY.