
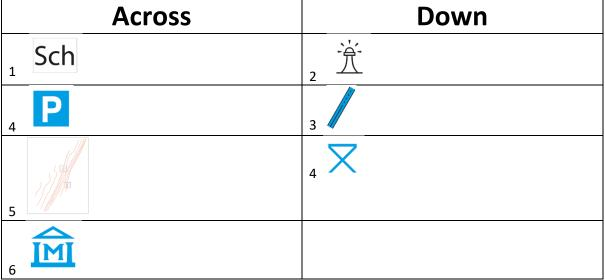


## Crossword

• Test your knowledge of OS Explorer map symbols. Use the picture clues to fill in the crossword.

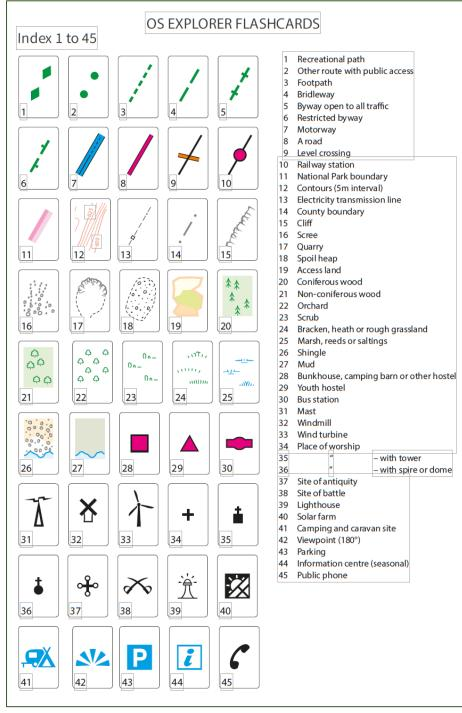




## List of symbols

You'll find all the symbols shown in 2 images below. These are the symbols on OS Explorer maps.

## Symbols image 1







- 46 **Emergency** phone
- 47 Recreation, leisure or sports centre

- 48 Picnic site
- World Heritage centre or area 49 50 Garden or arboretum
- 51 Nature reserve
- 52 Horse riding
- **Historic Scotland** 53
- National Trust 54
- 55 **English Heritage**
- Welsh Heritage (CADW) 56
- 57 Other tourist feature
- 58 Visitor centre
- 59 Toilets
- 60 Country park
- 61 Water activities (board) Water activities (paddle)
- 62 63 Water activities (powered)
- 64 Water activities (sailing)
- 65 Watersports centre (multi-activity)
- Boat hire 66
- 67 Public house
- 68 Slipway
- Preserved railway 69
- 70 Theme park Walk or trail 71
- 72 Mountain bike trail
- 73 Bike hire
- Cycle trail 74
- 75 Heritage centre
- 76 Museum
- 77 Art gallery
- 78 Castle
- 79 Historic house
- 80 Abbey or cathedral
- Fishing 81 82
- Craft centre 83 School
- Police station 84
- 85 Monument
- 86 Boundary stone
- 87 Footbridge
- 88 Post Office
- Normal Tidal Limit 89
- 90 Well, Spring

**Answers!** 

	<sup>1</sup> S	С	н	0	0	<sup>2</sup> L			<sup>3</sup> M	
						Т			0	
<sup>4</sup> P	Α	R	к	Т	N	G			т	
I						н			0	
С			⁵c	0	N	т	0	U	R	s
N						н			w	
I						0			Α	
С						U			Y	
						s				
			<sup>6</sup> M	U	S	E	U	м		